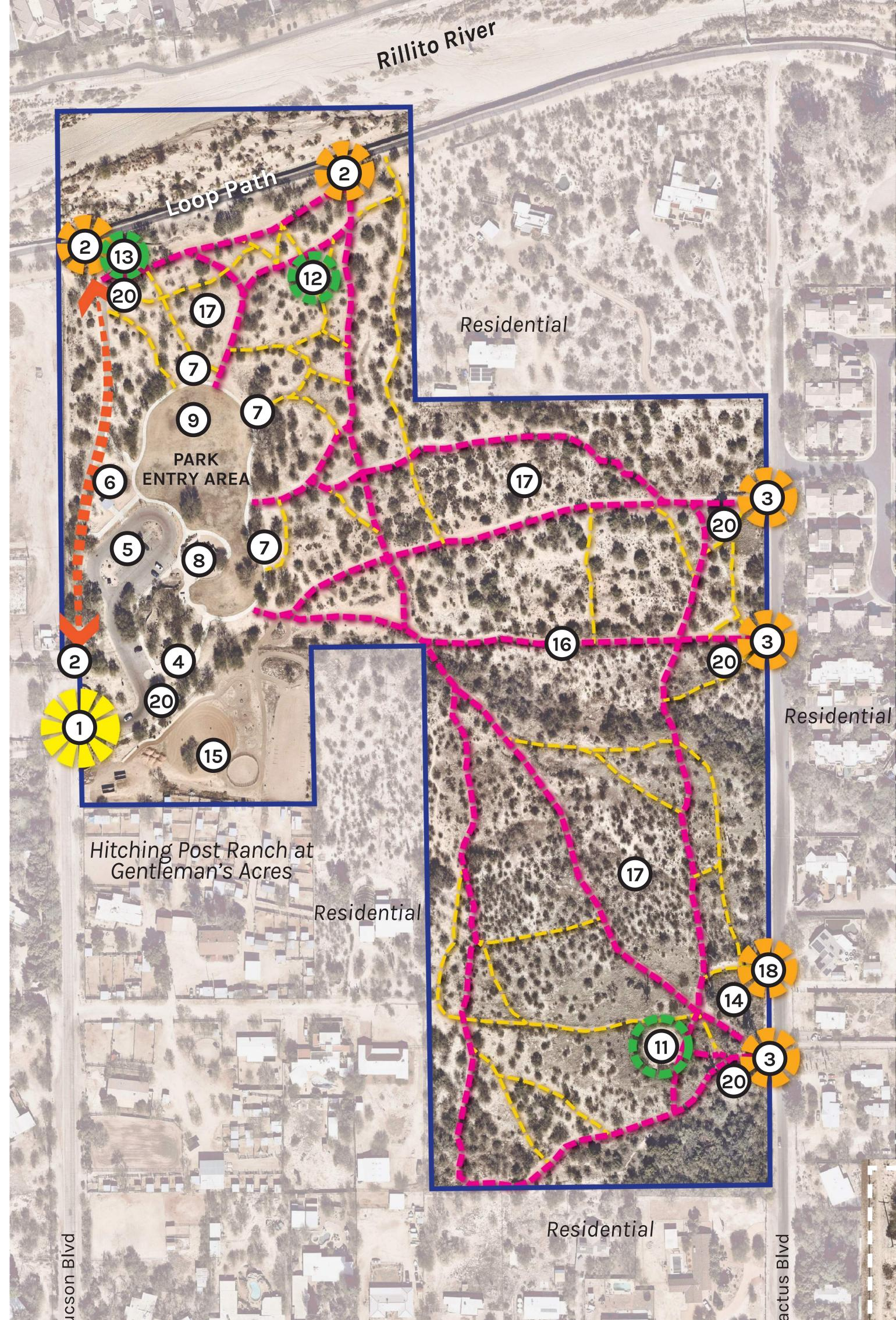
RIO VISTA NATURAL RESOURCE PARK

EXISTING SITE CONDITIONS | APRIL 2022







KEY

- 1 Vehicular Entry
- Gateway Plaza at Loop
- 2 Pedestrian/ Bike Entry
- Existing Eucalyptus Grove
- (3) Pedestrian/ Equestrian/ Bike Entry (15) Equestrian Area
- 4 Entry Plaza
- 16 Trails
- 5 Parking Lot
- (17) Native Desert Area
- 6 Restrooms
- 18) Service Entry
- 7 Ramadas (3)
- 19 Art Sculpture
- 8 Playground Area
- (20) Wayfinding Signs
- 9 Open Grass Area

Utility Service Connections

- irrigation

- electric

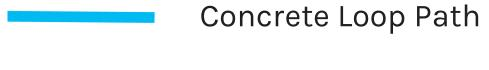
- (10) Interpretive Garden
- water

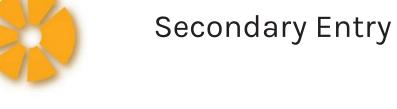
- (11) Labyrinth
- (12) Compassion Garden

SYMBOL LEGEND

Park Boundary (Partially Fenced)









Asphalt Path To Loop

Trail Amenity

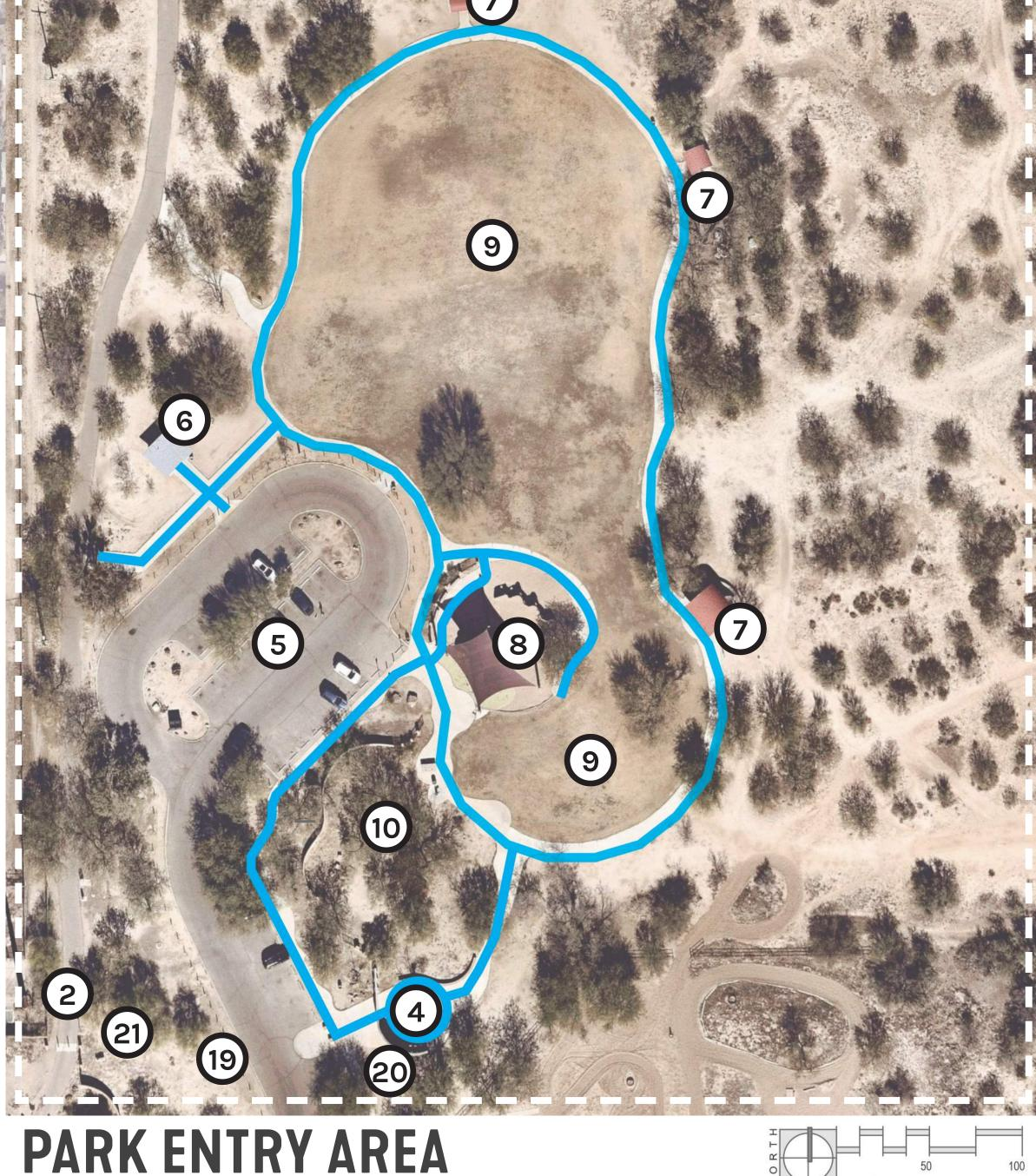
Secondary Trail

Primary Trail

SITE PLAN

NATURAL RESOURCE PARK DEFINED:

- Park land comprised of native desert open space that supports delicate ecological systems containing wildlife habitat, water resources, and endangered species.
- The role of the Tucson Parks and Recreation Department is to maintain, preserve, and restore when needed, the natural integrity of a resource park.
- As a guideline, no more than 15% of a designated natural resource park should include developed amenities. Rio Vista Natural Resource Park has approximately 12% developed amenity space.





PARKS & RECREATION

DRAFT

RIO VISTA NATURAL RESOURCE PARK

HARDSCAPE + BUILT AMENITIES | APRIL 2022



































DRAFT

RIO VISTA NATURAL RESOURCE PARK

LANDSCAPE + TRAIL AMENITIES | APRIL 2022





























